

SCALE 1:100 @ A1

Ethos Urban Pty. Ltd. ABN 13 615 087 931 ACN 615 087 931 www.ethosurban.com 173-185 Sussex Street Sydney NSW 2000 DISCLAIMER

This drawing shall only be used for the purpose for which it was commissioned. Unauthorised use of the drawings is prohibited. Do not scale this drawing. Use only figured dimensions. Report any discrepancy to the Architect or Urban Designer for clarification prior to the commencement of any work.

LEGEND / NOTES

—·— Site boundary Photomontage location Proposed sign (NTS)

ACM Aluminium composite material NGL Natural ground line

ISSUE REVISION BY APPROVED BY REVISION 17.12.20 DA Issue to DPIE

DEVELOPMENT APPLICATION ISSUE TO DPIE

PROJECT **DOOH Development Applications** Prepared for Sydney Trains

SCALE AS SHOWN @ A1

DRAWING Site Plan & General Arrangement 1 A-17.1 Site 17 - Granville (Southern Side) JOB NO. ISSUE DATE **DRAWN BY** DWG NO.

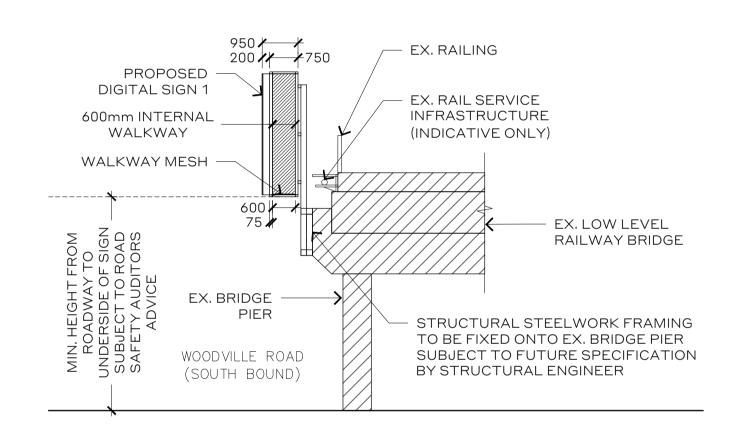
17.12.20

PN

A-17.1

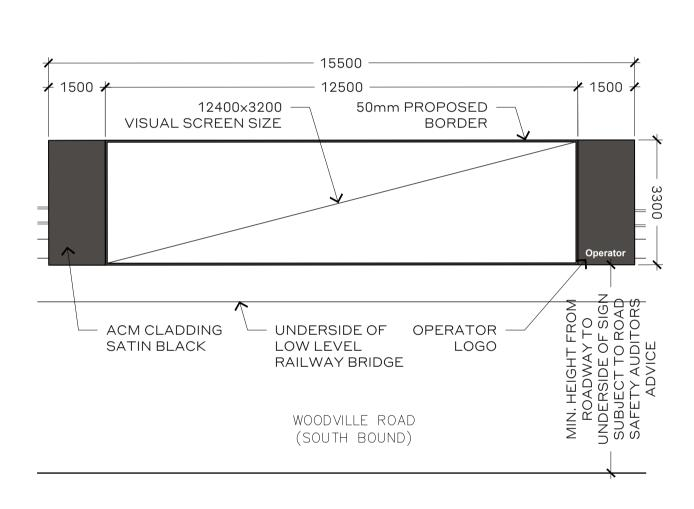
2200249

NOT FOR CONSTRUCTION



SECTION A-A

SCALE 1:100 @ A1



TYPICAL FRONT ELEVATION

SCALE 1:100 @ A1



PHOTOMONTAGE - VIEW 1

View from Woodville Road looking north

SCALE AS SHOWN @ A1 NOT FOR CONSTRUCTION



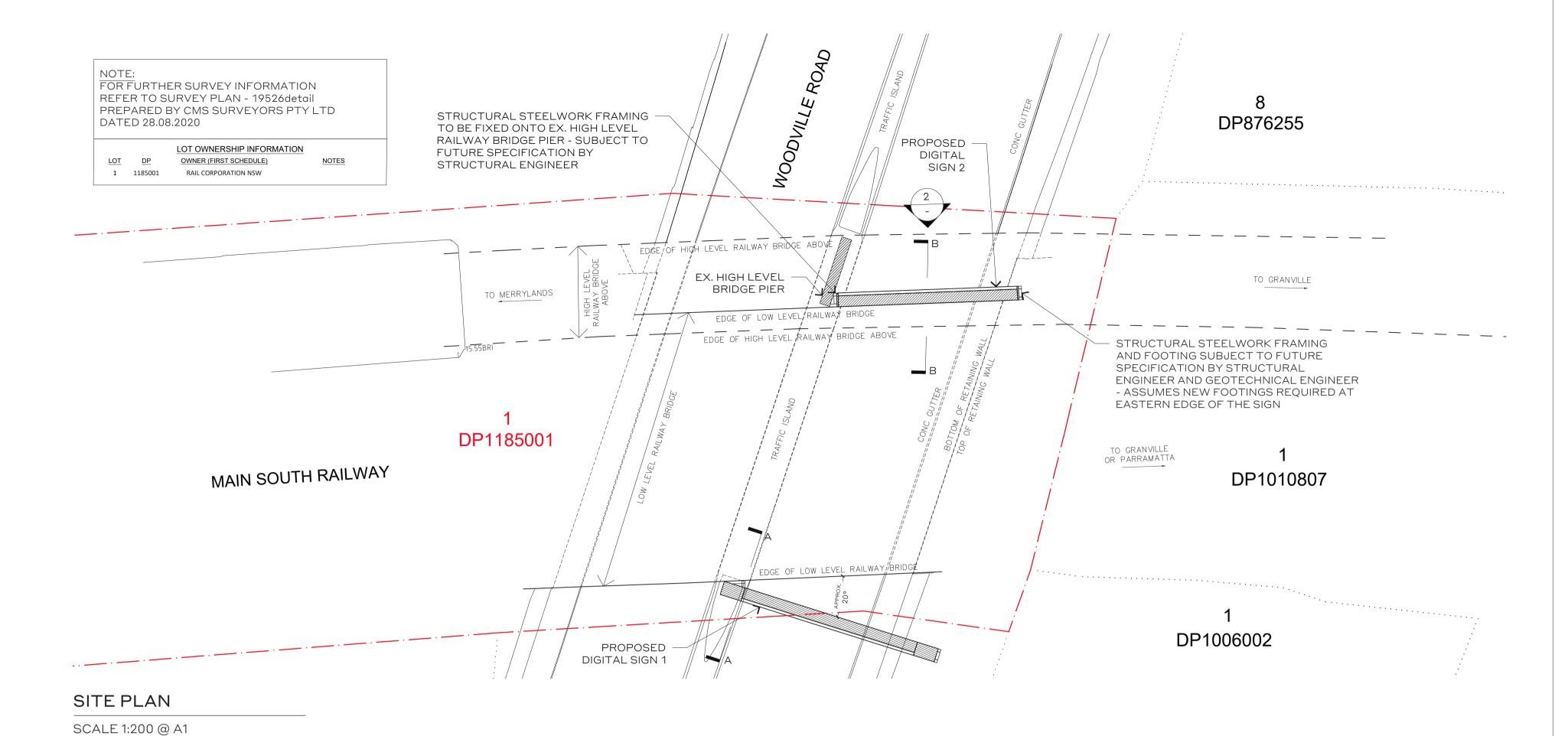
ISSUE	DATE	REVISION	REVISION BY	APPROVED BY
А	17.12.20	DA Issue to DPIE	PN	SM

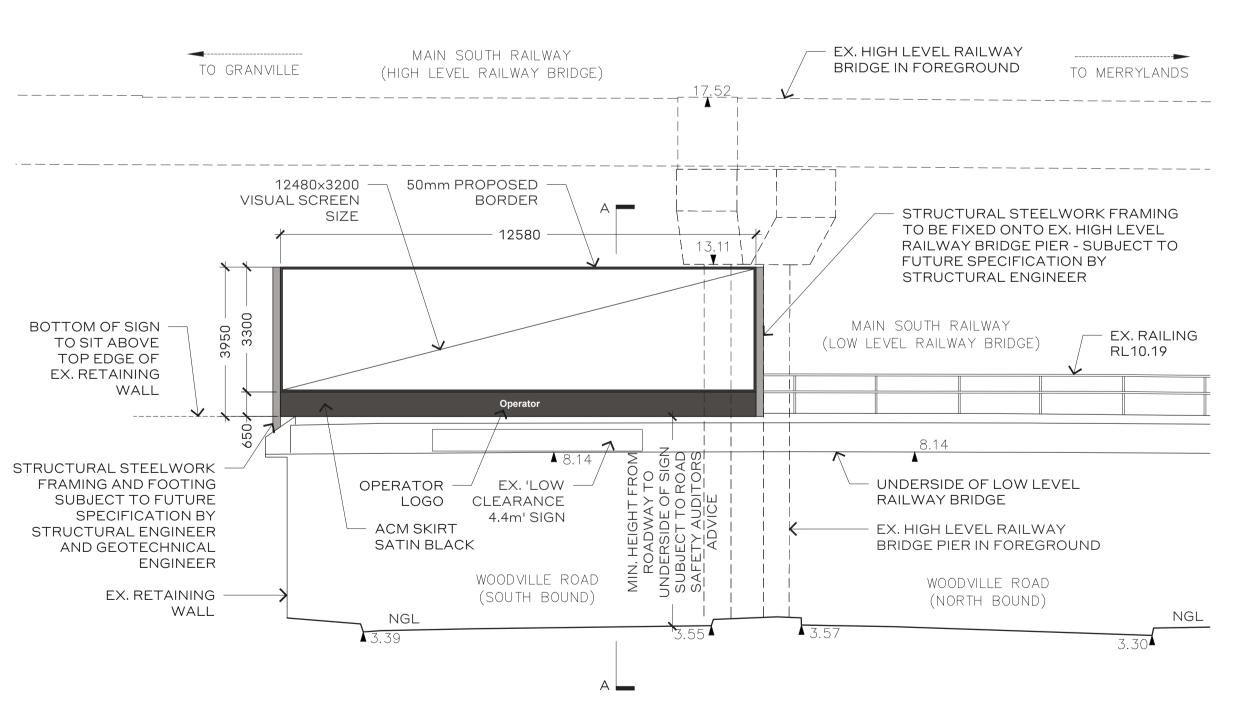
DEVELOPMENT APPLICATION ISSUE TO DPIE

PROJECT	DRAWI	
DOOH Development Applications	Sect	
Prepared for Sydney Trains	Site 17	

DRAWING								
Section, Elevation & Photomontage A-17.2								
Site 17 - Granville (Southern Side)								
JOB NO.	DWG NO.	ISSUE	DATE	DRAWN BY				
2200249	A-17.2	А	17.12.20	PN				







EX. HIGH LEVEL RAILWAY BRIDGE 750 750 200 - EX. HIGH LEVEL RAILWAY BRIDGE PIER PROPOSED WALKWAY DIGITAL SIGN 2 MESH 600mm INTERNAL WALKWAY EX. RAILING **ACM SKIRT** EX. LOW — LEVEL RAILWAY BRIDGE WOODVILLE ROAD (SOUTH BOUND)



NORTH ELEVATION

SCALE 1:100 @ A1

SECTION B-B

SCALE 1:100 @ A1

PHOTOMONTAGE - VIEW 2

View from Woodville Road looking south

NOT FOR CONSTRUCTION

Ethos Urban Pty. Ltd. ABN 13615087931 ACN 615087931 173-185 Sussex Street Sydney NSW 2000 DISCLAIMER

This drawing shall only be used for the purpose for which it was commissioned. Unauthorised use of the drawings is prohibited. Do not scale this drawing. Use only figured dimensions. Report any discrepancy to the Architect or Urban Designer for clarification prior to the commencement of any work.

LEGEND / NOTES —·— Site boundary # Photomontage location

NGL Natural ground line Proposed sign (NTS)

ACM Aluminium composite material

REVISION BY APPROVED BY DA Issue to DPIE

DEVELOPMENT APPLICATION ISSUE TO DPIE SCALE AS SHOWN @ A1

PROJECT **DOOH Development Applications** Prepared for Sydney Trains

DRAWING

JOB NO.

2200249

A-17.3

Site Plan & General Arrangement 2 A-17.3 Site 17 - Granville (Northern Side)

17.12.20

**DRAWN BY**